



## Appendix B

Existing Traffic Flows

DRAFT

Figure 1 Traffic Volumes: Thorndon Quay - Mulgrave to Moore Street (June 2019)

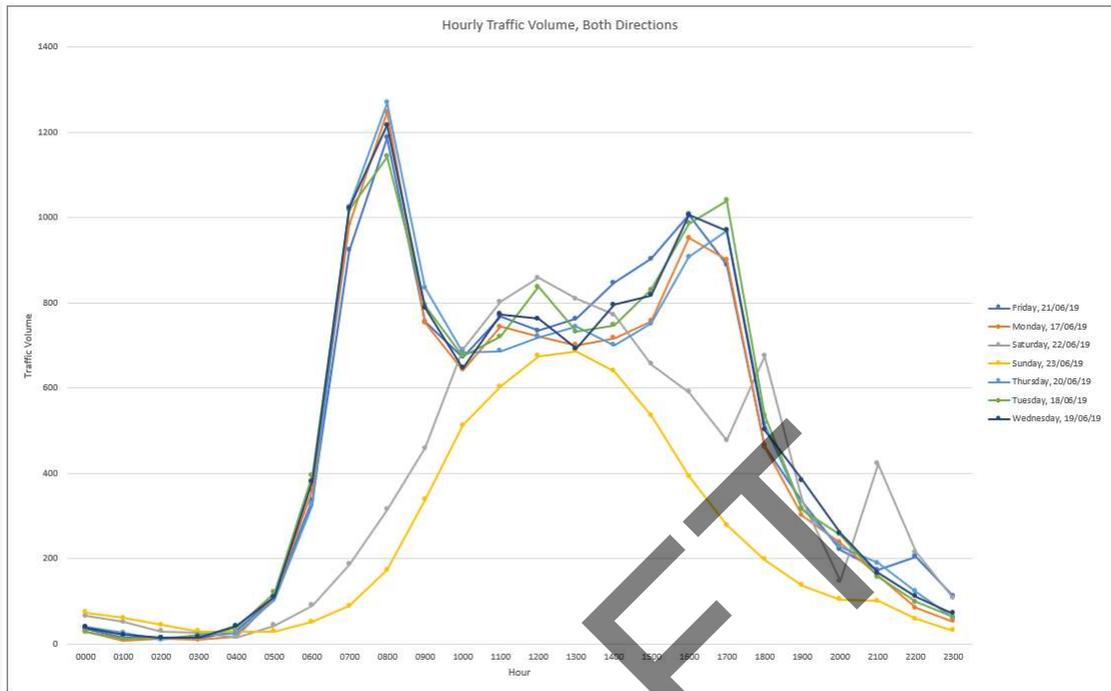


Figure 2 Traffic Volumes: Thorndon Quay – Davis Street to Tinakori Road (November 2019)

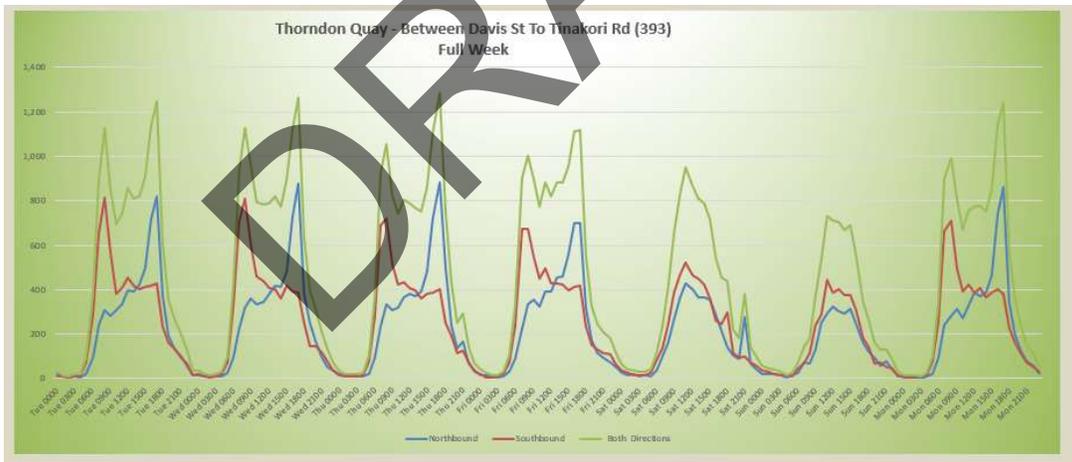


Figure 3 Traffic Volumes: Hutt Road – Tinakori Road to Sat Street (March 2019)

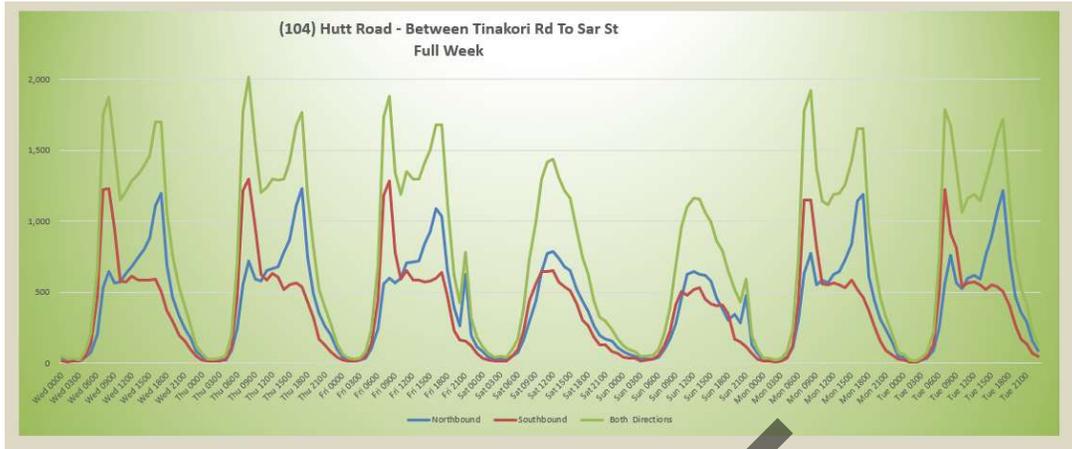


Figure 4 Traffic Volumes: Hutt Road – Aotea Quay to School Road (March 2019)

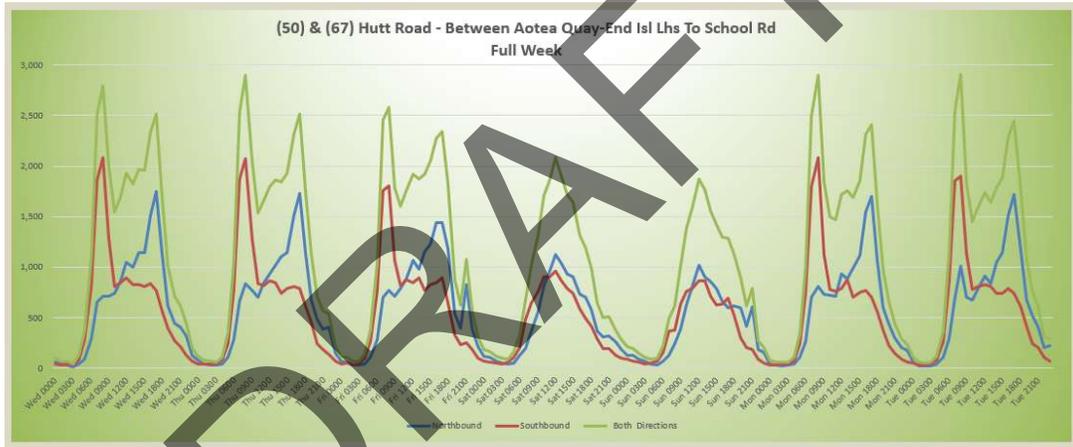


Figure 5 Traffic Volumes: Hutt Road – Westminster Street to Rangiora Avenue (February 2019)

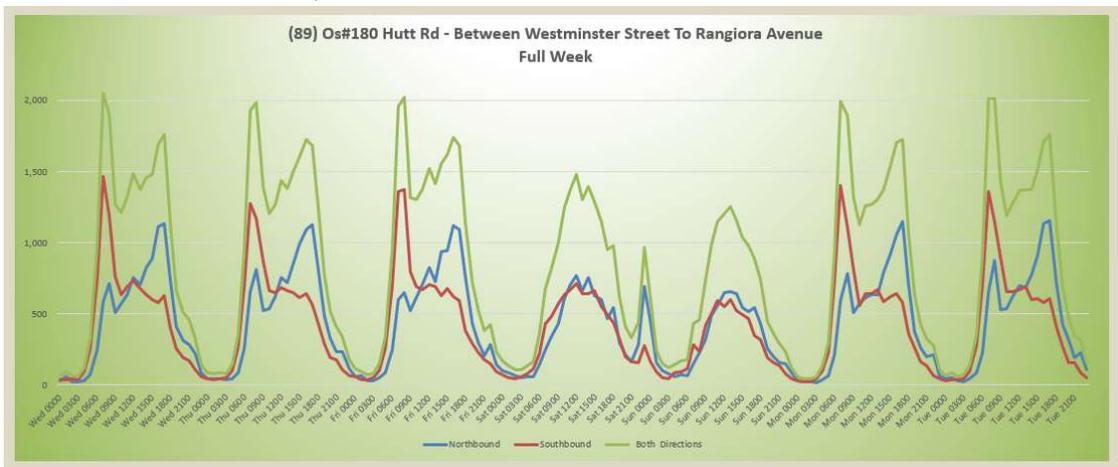
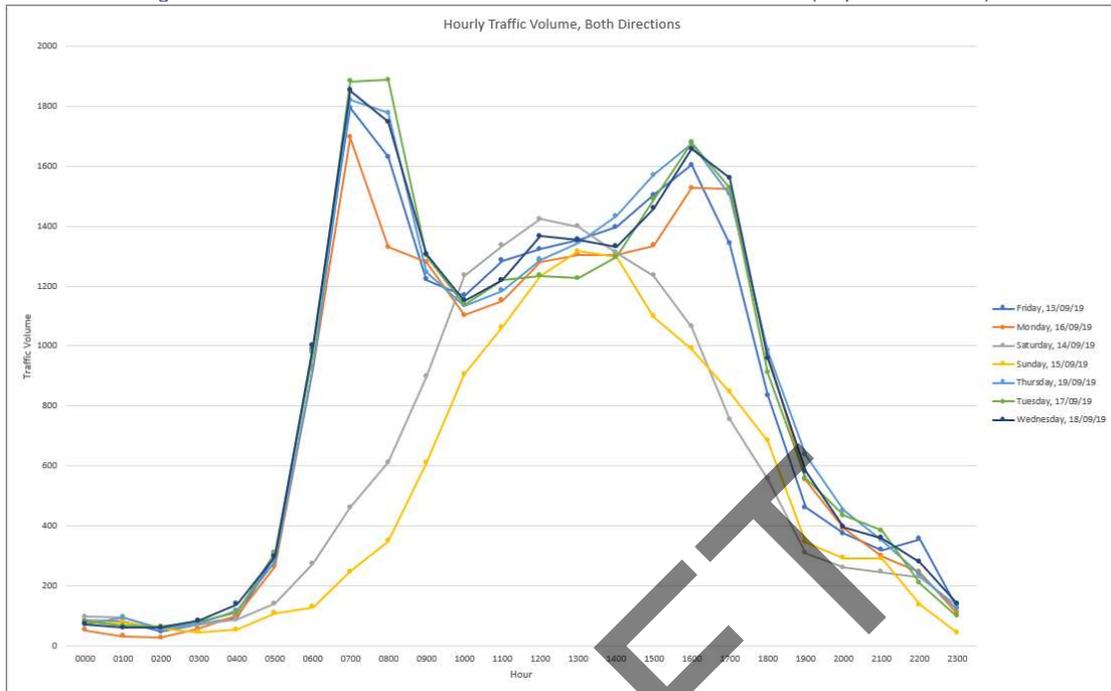


Figure 6 Traffic Volumes: Hutt Road – Jarden Mile to Onslow Road (September 2019)



DRAFT